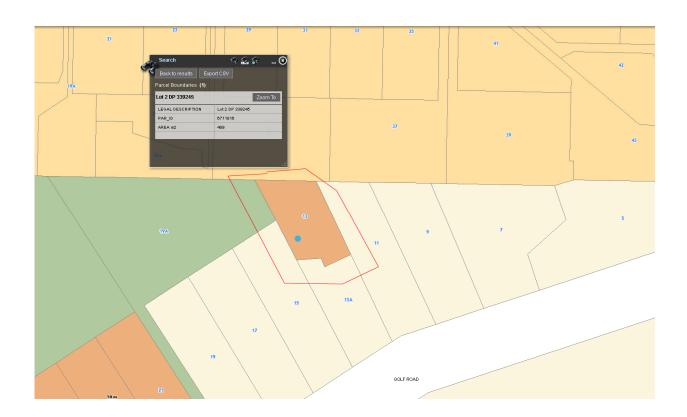


Subject Site (if applicable)	13 Golf Rd, New Lynn
Legal Description (if applicable)	Lot 2 DP 339245
Description of change	Rezone to Single House zone



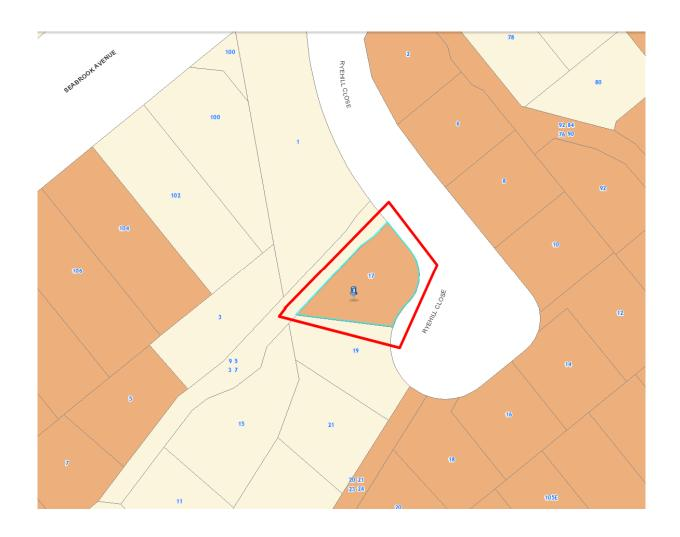


Subject Site (if applicable)	9, 17, 25 and 35 Meadowvale Rise, TITIRANGI
Legal Description (if	Lot 46 DP 129122
applicable)	Lot 45 DP 129122
	Lot 44 DP 129121
	Lot 43 DP 129121
	Lot 42 DP 129121
Description of change	Rezone to Single House zone
	· ·



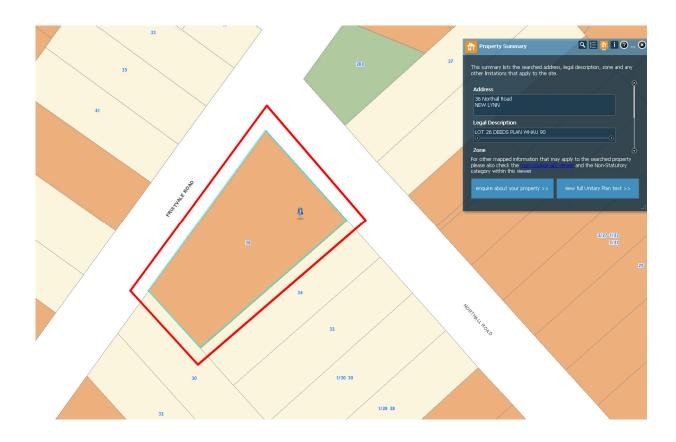


Subject Site (if applicable)	17 Ryehill Close, NEW LYNN
Legal Description (if applicable)	LOT 15 DP 176796
Description of change	Rezone to Single House zone





Subject Site (if applicable)	36 Northall Road, NEW LYNN
Legal Description (if applicable)	Lot 26 DEEDS Whau 90
Description of change	Rezone to Single House zone



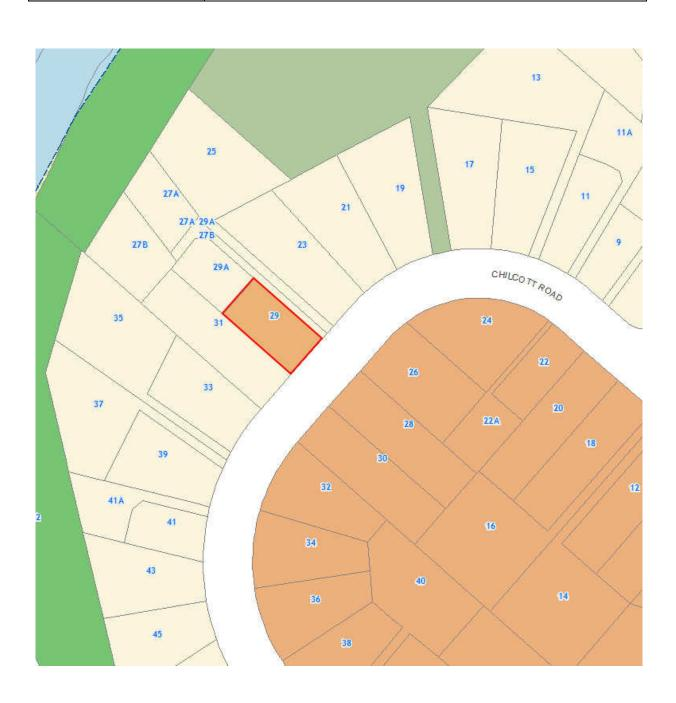


Subject Site (if applicable)	15 & 16 Cajero Place, GREEN BAY
Legal Description (if	LOT 1 DP 210289
applicable)	LOT 39 DP 54161
Description of change	Rezone to Mixed House Suburban zone



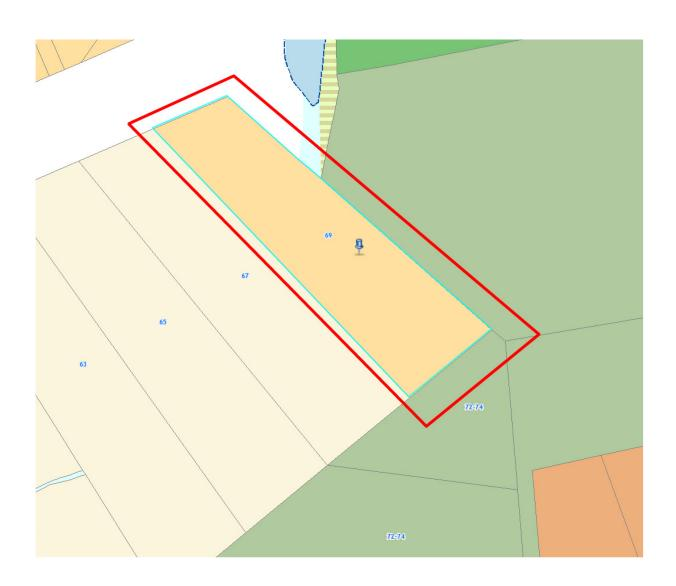


Subject Site (if applicable)	29 Chilcott Road, HENDERSON
Legal Description (if applicable)	Lot 1 DP 169463
Description of change	Rezone to Single House zone



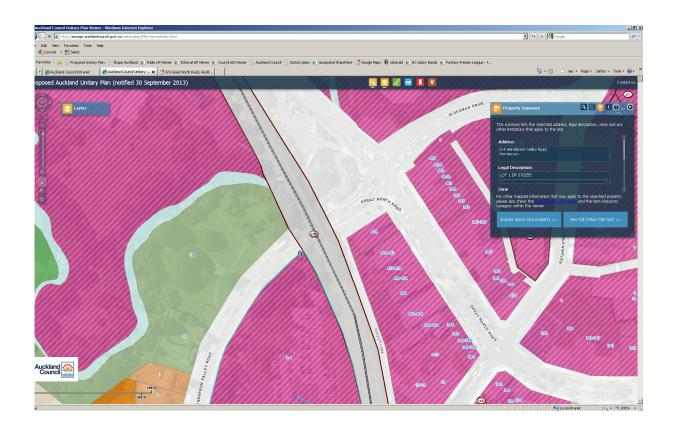


Subject Site (if applicable)	69 Woodside Road, MASSEY
Legal Description (if applicable)	LOT 32 DP 670
Description of change	Rezone to Single House zone



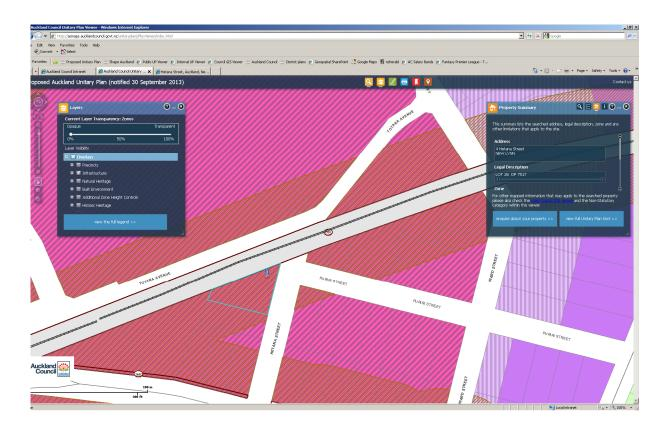


Subject Site (if applicable)	Henderson Valley road Adjacent to 2-4 Henderson Valley Road Designation ID 6300 (New Zealand Railways Corporation (KiwiRail))
Changes required to be made	Rezone Strategic Transport Corridor to Road zone where Designation 6300 intersects with Henderson Valley Road so that it is cut by Henderson Valley road.



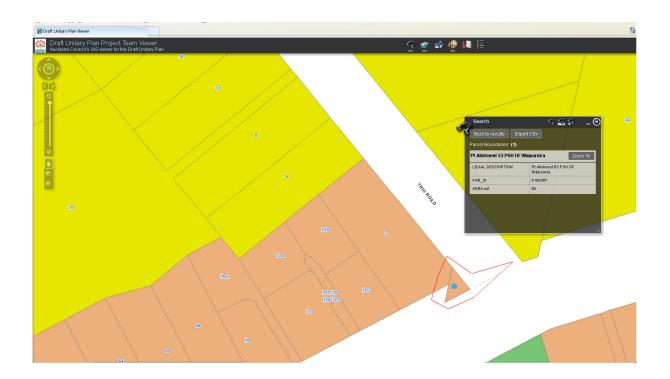


Subject Site (if applicable)	Adjacent to 4 Hetana Street, New Lynn
applicatio)	Designation ID 6300 (New Zealand Railways Corporation (KiwiRail))
Changes required to be	
made	Rezone the portion of Strategic transport corridor zone at the intersection as Road zone





Subject Site (if	2 Trig Road
applicable) Legal Description (if	Pt Allotment 53 Psh Waiparera
applicable)	1 t / motificiti 30 1 311 vvalparera
Changes required to be	small cnr parcel & sliver on road to be rezoned road
made	



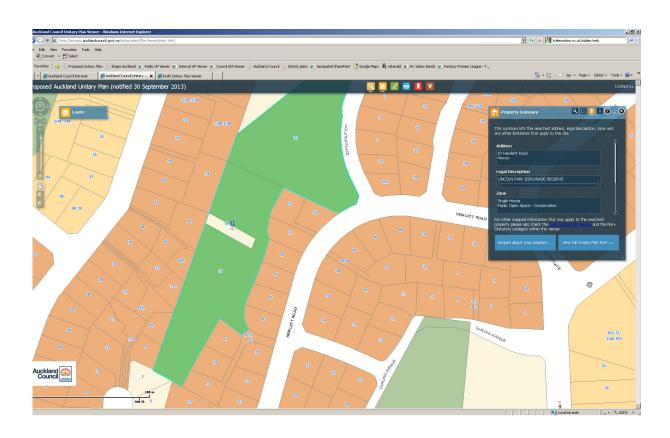


Subject Site (if applicable)	New road off Fred Taylor Rd part of road mistakenly zoned Open Space see map
Legal Description (if applicable)	ROAD
Changes required to be made	Rezone the area of open space that covers road to road



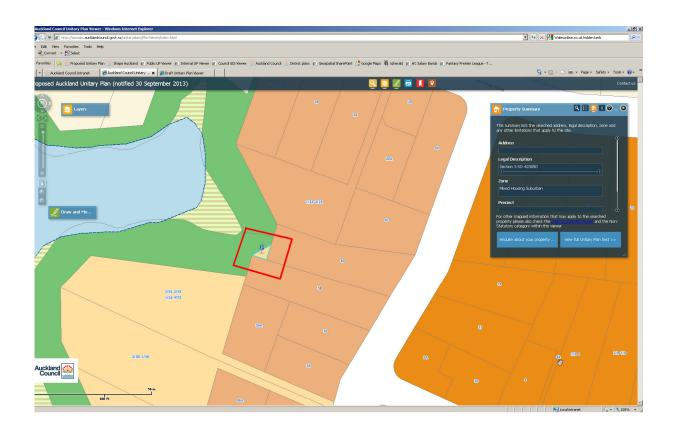


Subject Site (if	57 Hewlett Road Massey
applicable)	
Legal Description (if	Lot 157 DP 196898
applicable)	
Changes required to be	Rezone parcel to Public Open Space – Conservation
made	



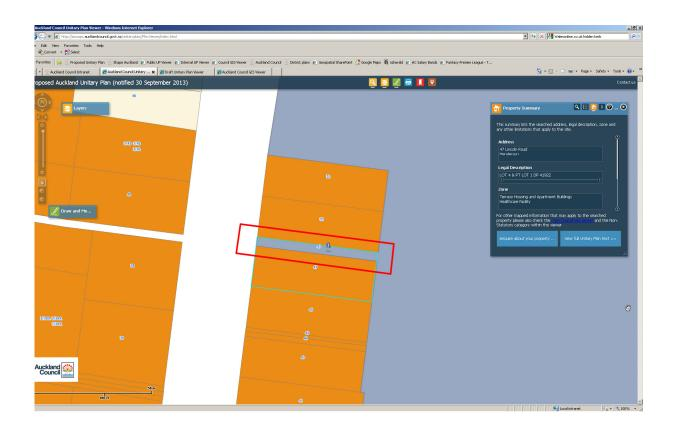


Subject Site (if	Adjacent 60 Tudor Road, Henderson
applicable)	
Legal Description (if	Lot 157 DP 196898
applicable)	
Changes required to be	Rezone parcel to Open Space Conservation
made	



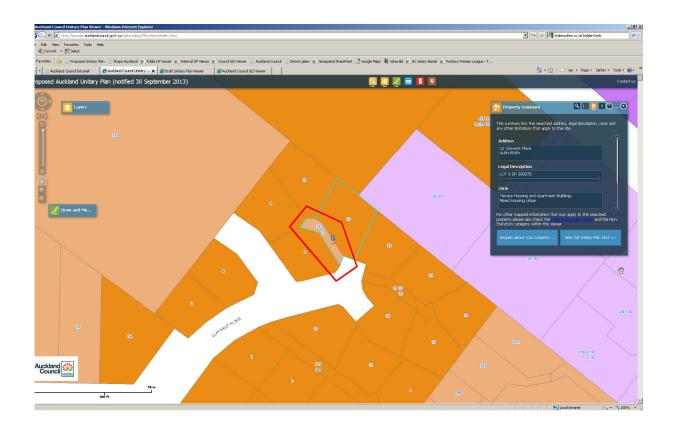


Subject Site (if applicable)	47 Lincoln Road, Henderson
Legal Description (if applicable)	Pt Lot 1 DP 41922
Changes required to be made	Rezone parcel to Terraced Housing and Apartment Buildings



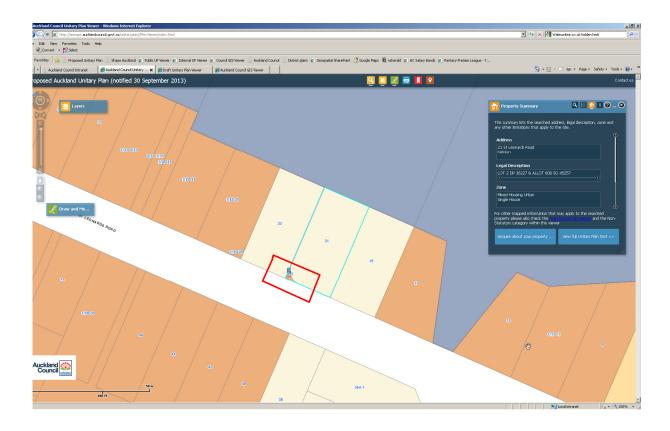


Subject Site (if applicable)	12 Claywest Place, GLEN EDEN
Legal Description (if applicable)	Lot 22 DP 309078
Changes required to be made	Rezone parcel to Terraced Housing and Apartment Buildings



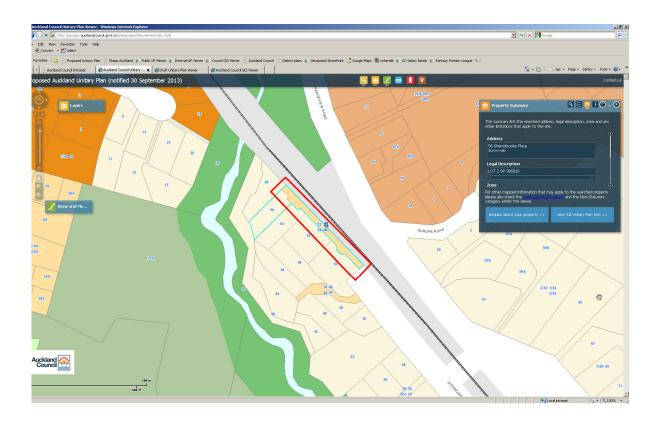


Subject Site (if applicable)	21 St Leonards Road, Kelston
Legal Description (if	Allotment 608 PSH OF Waikomiti
applicable)	, mountain odd i di'i di Wamonin
Changes required to be	Rezone parcel to Single House
made	

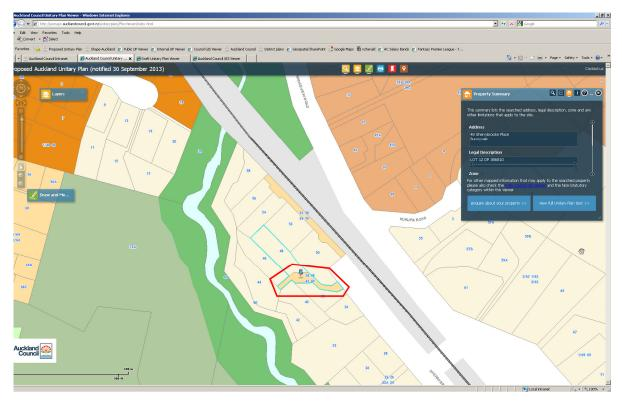




Subject Site (if	56 Sherrybrooke Place, Sunnyvale
applicable)	48 Sherrybrooke Place, Sunnyvale
Changes required to be	Rezone parcels to Single House
made	

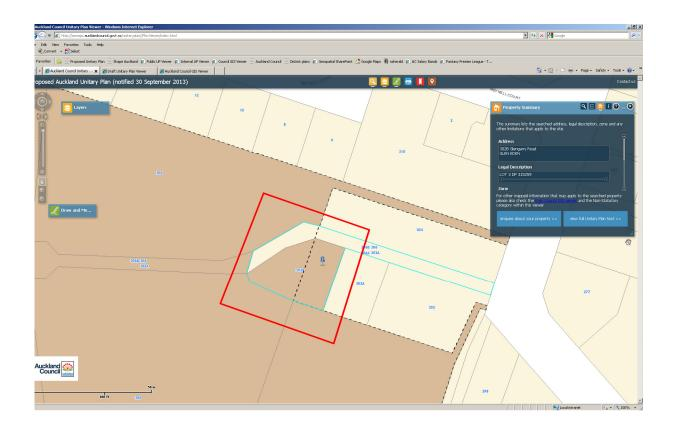






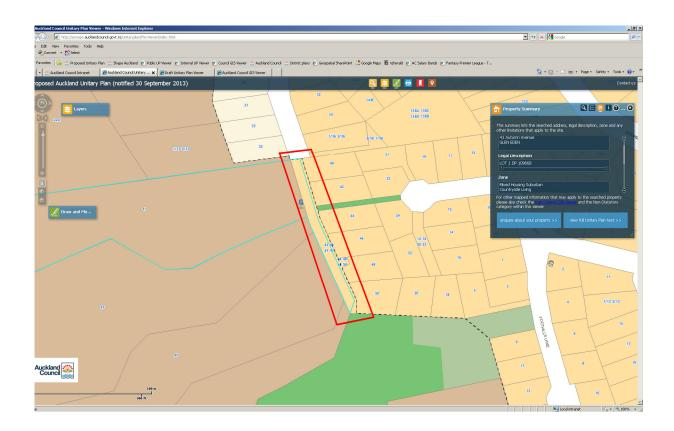


Subject Site (if applicable)	302B Glengarry Road, GLEN EDEN
Legal Description (if applicable)	1. Lot 3 DP 315259 2. Lot 9 DP 315259
Changes required to be made	Rezone parcel with Countryside living outside and Single house zone inside the RUB (a split zoning along RUB boundary) Rezone driveway to Countryside Living where it extends beyond the RUB (Split zoning) OR: ADJUST RUB TO COVER 302B AND REZONE 302B TO
	SINGLE HOUSE





Subject Site (if applicable)	42 Autumn Avenue, GLEN EDEN
Legal Description (if	1. Lot 45 DP 210267
applicable)	2. Lot 6 DP 109668
Changes required to be made	Rezone driveway to Countryside Living where it extends beyond the RUB (Split zoning)





Subject Site (if applicable)	480 Te Atatu Road
Legal Description (if applicable)	Lot 5 DP 367559
Changes required to be made	Rezone the parcel to 'Single House'.



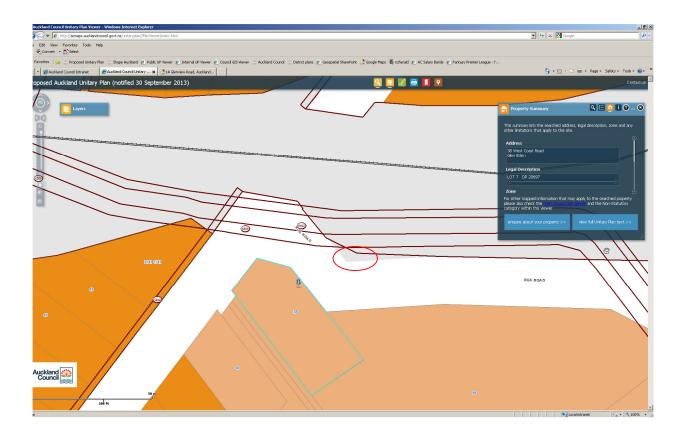


Subject Site (if applicable)	Meadowvale Rise
Legal Description (if	Lot 42 DP 129121
applicable)	Lot 43 DP 129121
	Lot 44 DP 129121
	Lot 45 DP 129121
	Lot 46 DP 129121
Changes required to be	Rezone the driveway parcels to 'Single House'.
made	· ·



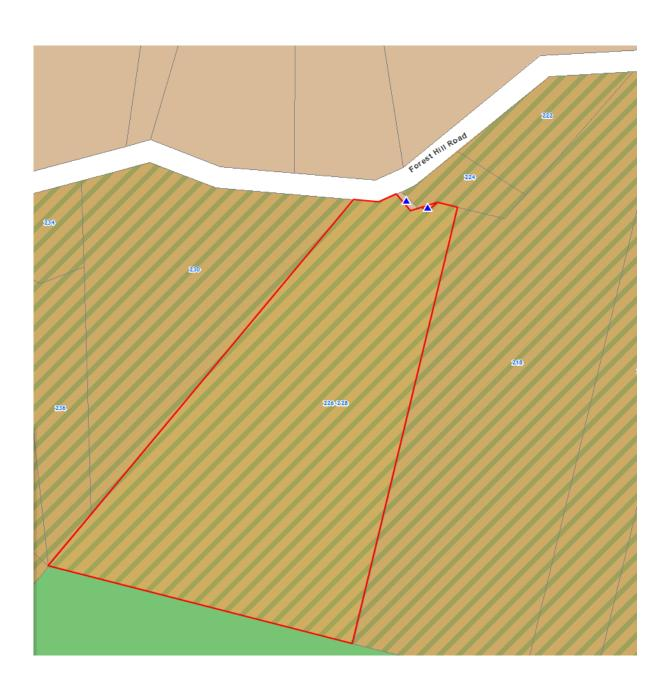


Subject Site (if applicable)	Rua Road (opposite 38 West Coast Road Glen Eden)
	Designation ID 6300 (New Zealand Railways Corporation (KiwiRail))
Changes required to be	
made	Rezone the portion of Strategic transport corridor zone which sits
	outside of the designation to Road zone.






Subject Site (if	226-228 Forest Hill Road
applicable)	
Legal Description (if	-DP 25675
applicable)	-Pt Lot 1 DP 10987
Recommended	
Change(s)	Change zoning of the 2 parcels to 'Rural Conservation'.
J , ,	



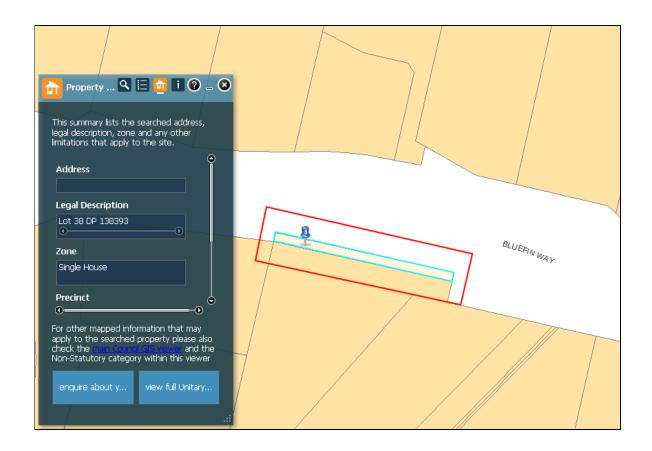


Subject Site (if	167 Piha Road, Piha
applicable)	
Legal Description (if	PT LOT 1 DP 52872 & SEC 4 SO 50733
applicable)	
Recommended	
Change(s)	Change zoning of the parcel to 'Rural Conservation'.
- , ,	





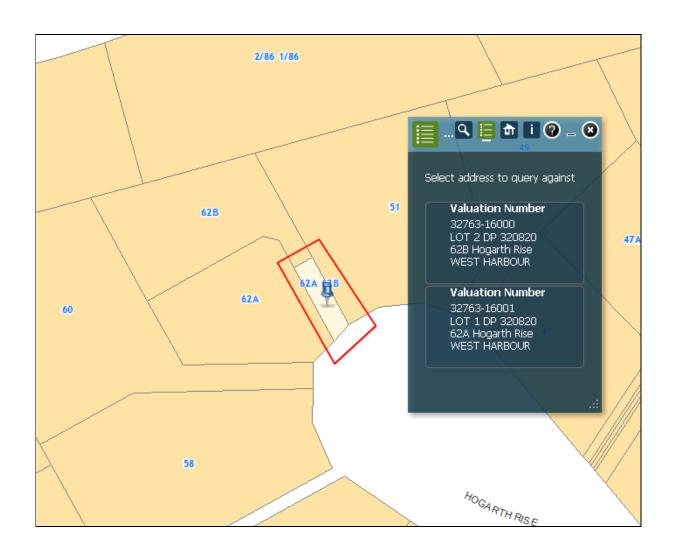
Subject Site (if	1/16 & 2/16 Bluefin Way
applicable)	
Legal Description (if	Lot 38 DP 138393
applicable)	
Changes required to be	Change zoning of the small parcel to 'Reserve'
made	







Subject Site (if applicable)	62B Hogarth Rise, WEST HARBOUR
Legal Description (if applicable)	Lot 3 DP 320820
Changes required to be made	Change zoning of this parcel to 'Mixed Housing Suburban'





Subject Site (if	149-151 Kauri Road
applicable) Legal Description (if	PT LOTS 46 47 DP 8224 & PT LOT 5 DP 43122
applicable)	1 1 20 10 17 21 022 10 1 10 122
Changes required to be	Change zoning of this parcel from 'Single House' to 'Public Open
made	Space Conservation'.



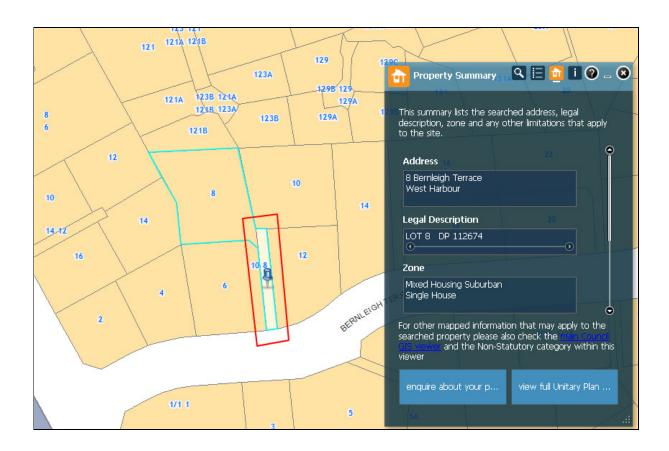


Subject Site (if	16-18 Kearney Place Massey
applicable)	
Legal Description (if	Lot 9 DP 136285
applicable)	
Changes required to be	Change zoning of this parcel from 'Mixed Housing Suburban' to
made	'Mixed Housing Urban.
	-



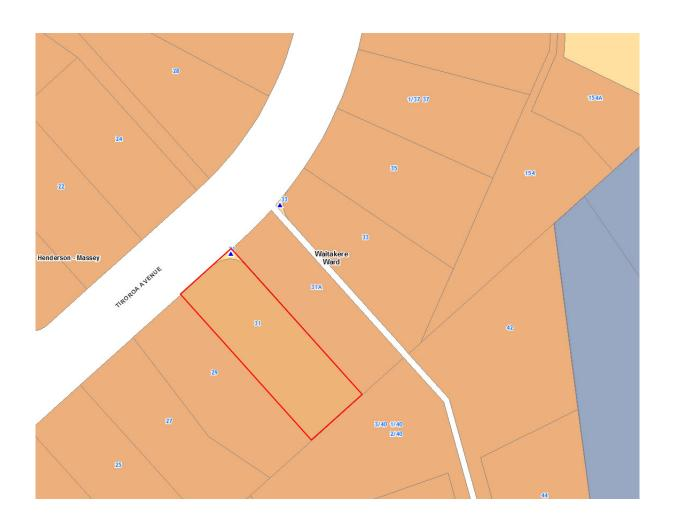


Subject Site (if	8 & 10 Bernleigh Terrace, West Harbour
applicable)	
Legal Description (if	Lot 22 DP 112674
applicable)	
Changes required to be	Change zoning to 'Mixed Housing Suburban'
made	



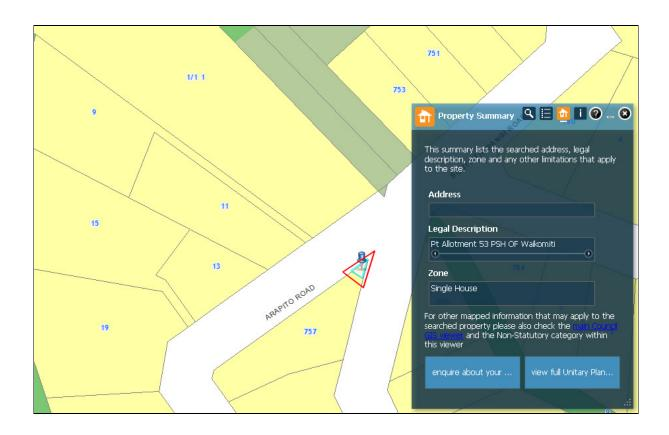


Subject Site (if	31 and 33 Tiroroa Avenue
applicable)	
Legal Description (if	Allotment 613 PSH OF Waikomiti
applicable)	Allotment 612 PSH OF Waikomiti
Changes required to be	Change zoning of this parcel from 'Mixed Housing Suburban' to
made	'Mixed Housing Urban'.
	-



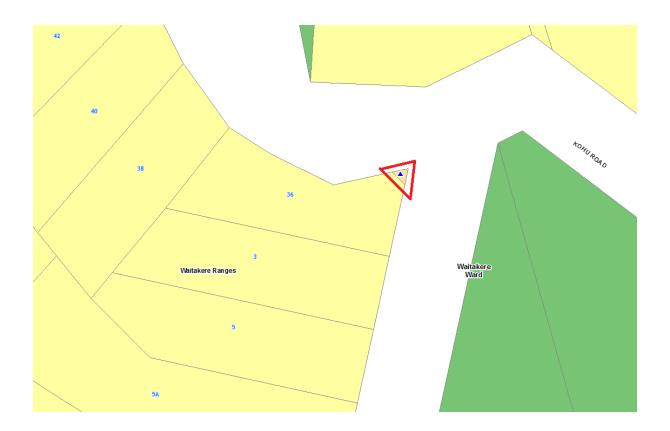


Subject Site (if applicable)	Near 757 South Titirangi Road, TITIRANGI
Legal Description (if applicable)	Pt Allotment 53 PSH OF Waikomiti
Changes required to be made	Change zoning of the small parcel to 'Road'





Subject Site (if applicable)	Near 36 Kohu Road, Titirangi
Legal Description (if applicable)	Near Lot 7 Dp 31178
Changes required to be made	Change zoning of this parcel from 'Large Lot' to 'Road'.





Subject Site (if	30 Otitori Bay Road Titirangi
applicable)	
Legal Description (if	LOT 2 DP 13120 & LOT 1 DP 62594
applicable)	
Changes required to be	Change zoning of this parcel from 'Mixed Housing Suburban to 'Large
made	Lot'.



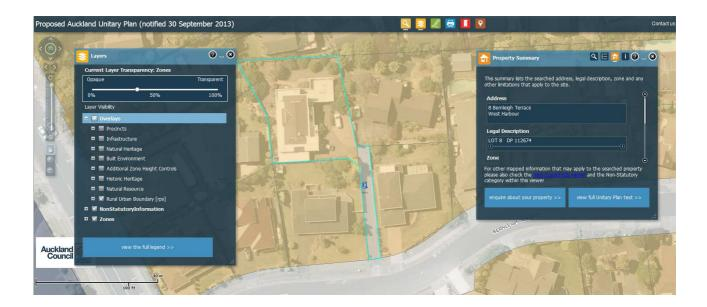


Subject Site (if	Adjacent to 49 Graham Avenue, TE ATATU PENINSULA
applicable)	
Legal Description (if	
applicable)	
Changes required to be	Remove the 'Mixed Housing Suburban' zoning from the accessway.
made	Rezone it as Terrace Housing and Apartment Buildings





Subject Site (if applicable)	8 and 10 Bernleigh Terrace, West Harbour
Legal Description (if applicable)	Lot 2 DP 70826
Description of change	Rezone to Mixed Housing Suburban



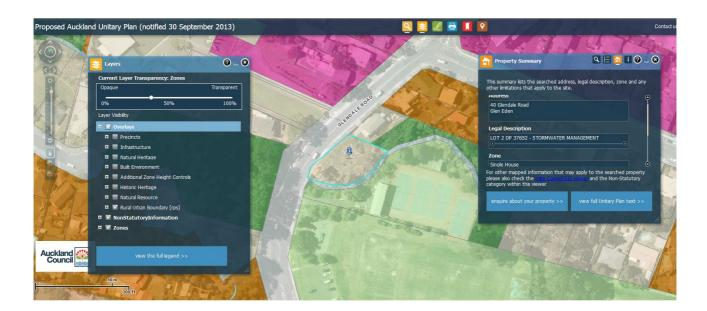


Subject Site (if applicable)	112-122 Glendale Road Glen Eden
Legal Description (if applicable)	CERAMCO PARK
Description of change	Rezone area along stream bank POS Conservation



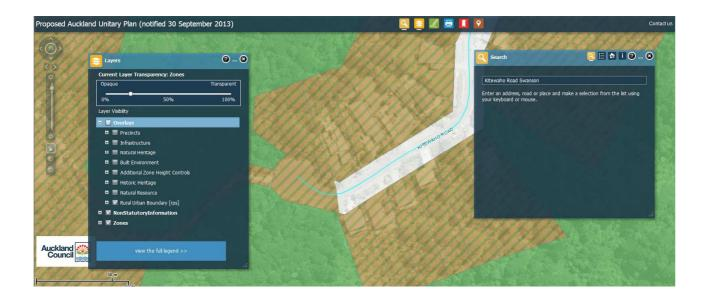


Subject Site (if applicable)	40 Glendale Road, Glen Eden
Legal Description (if applicable)	LOT 2 DP 37652 - STORMWATER MANAGEMENT
Description of change	Rezone to POS Conservation





Subject Site (if applicable)	Kitewaho Road, Swanson, cul-de sac
Legal Description (if applicable)	
Description of change	Remove zoning – this is a legal road





Subject Site (if applicable)	702 Swanson Road, Swanson
Legal Description (if applicable)	Swanson Oaks Reserve
Description of change	Rezone to POS Civic Spaces

